## **Redcar & Cleveland Borough Council Adults and Communities**

## Memo

From: Mr Mick Gent To: **Development Department** 

**Contaminated Land** Job Title:

Officer

Our Ref: 172180

Email:

Date: 25/04/2022 Your Ref: R/2022/0342/CD

Planning Consultation Con Tel Ext: 01287 612429

Name:

Mr Pedlow

Response Land

## **Environmental Protection Planning Consultation Response**

Proposal:	PARTIAL DISCHARGE OF 25 (GAS RISK ASSESSMENT)
	PHASE 3 OF OUTLINE PLANNING PERMISSION
	R/2020/0357/OOM FOR DEMOLITION OF EXISTING
	STRUCTURES ON SITE AND THE DEVELOPMENT OF UP TO
	418,000 SQM (GROSS) OF GENERAL INDUSTRY (USE
	CLASS B2) AND STORAGE OR DISTRIBUTION FACILITIES
	(USE CLASS B8) WITH OFFICE ACCOMMODATION (USE
	CLASS B1), HGV AND CAR PARKING AND ASSOCIATED
	INFRASTRUCTURE WORKS ALL MATTERS RESERVED
	OTHER THAN ACCESS
Premises:	South Tees Development Corporation, Trunk Road, Redcar, TS10 5QW

## **Comments:**

With reference to the above planning application, I would confirm that I have assessed the following environmental impacts which are relevant to the development and would comment as follows:

I note that a Ground Gas Risk Assessment Technical note in support of partial discharge of condition 25 has been submitted.

Chapter H Ground conditions and remediation for R/2020/0357/OOM Section H4.4 states:

It is important to note that four specific land parcels are enveloped by, but excluded from, the proposed development area which may be nonetheless potentially significant off-site sources of contamination. These areas are listed and shown in Figure 1 below

- 1 Former SSI High Tip Iron and steel by-products landfill;
- 2 Highfield Environmental Facilities Hazardous and non-hazardous waste landfill;

- 3 Hanson Concrete and Tarmac Teesside leasehold areas; and
- 4 South Bank Coke Ovens (SBCO) -




Figure1

However, the Clarkebond Ground Gas Risk Assessment Technical note includes the coke ovens shown the proposed masterplan in Figure 2

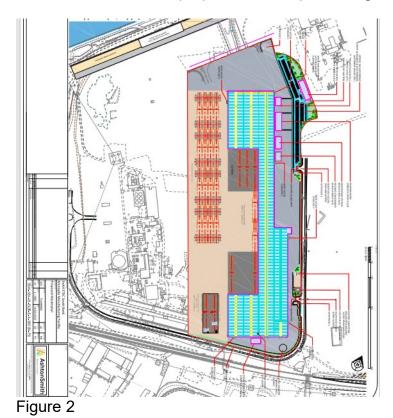


Figure 3 shows the area in relation to the area covered by the outline permission (R/2020/0357/OOM) (black line boundary) and it is only this area that can be discharged at this time.

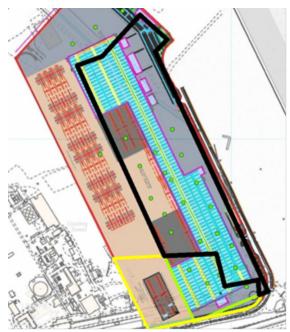


Figure 3

The Ground Gas Risk Assessment Technical note is acceptable to partially discharge condition 25 however, this is only currently applicable to the area enclosed by the black boundary line as denoted in Figure 3.